RESOLUTION NO. 2014-284

A RESOLUTION OF THE CITY COUNCIL OF THE CITY OF ELK GROVE DECLARING ITS INTENT TO ADOPT A GENERAL PLAN AMENDMENT AND REZONE, AND APPROVE A TENTATIVE SUBDIVISION MAP AND DESIGN REVIEW FOR TENTATIVE SUBDIVISION MAP LAYOUT FOR THE CAPITAL RESERVE PROJECT (EG-14-008); ASSESSOR PARCEL NUMBER: 116-0070-014

- WHEREAS, the Planning Department of the City of Elk Grove received an application on March 17, 2014 from Pappas Arizona, LP (the Applicants) requesting a General Plan Amendment, Rezone and Tentative Subdivision Map (and Design Review for subdivision layout) (the Project); and
- WHEREAS, the proposed Project is located on real property in the incorporated portions of the City of Elk Grove more particularly described as APN: 116-0070-014; and
- WHEREAS, the Project qualifies as a project under the California Environmental Quality Act (CEQA), Public Resource Code §§21000 et seq.; and
- WHEREAS, an Environmental Impact Report for the 2014 Housing Element Update was certified by the City Council on February 12, 2014; and
- WHEREAS, the 2014 Housing Element Update EIR considered development of the Project site with residential uses; and
- **WHEREAS**, on August 18, 2014, the City released a Notice of Preparation for a Subsequent EIR (SEIR) for the Project; and
- WHEREAS, on October 3, 2014, the City released a Notice of Availability for the Draft SEIR and the 45-day comment period was from October 3, 2014 through November 17, 2014; and
- WHEREAS, the Planning Department considered the Project request pursuant to the Elk Grove General Plan, the Elk Grove Municipal Code Title 23 (Zoning), and all other applicable State and local regulations; and
- WHEREAS, the Planning Commission held a duly noticed public hearing as required by law to consider all of the information presented by staff, information presented by the Applicant, and public testimony presented in writing and at the meeting, and voted 4-0 to recommend approval of the Project to the City Council; and
- WHEREAS, Section 65358(b) of the California Government Code limits the City to four (4) General Plan amendments annually; and

WHEREAS, for this reason, and to accommodate development, the City will consolidate General Plan Amendments as one amendment approval, to be heard by the City Council at the December 10, 2014 hearing date under a separate item (Item 9.5); and

WHEREAS, the City Council held a duly noticed public hearing as required by law to consider all of the information presented by staff, information presented by the Applicant, and public testimony presented in writing and at the meeting.

NOW, THEREFORE, BE IT RESOLVED, that the City Council of the City of Elk Grove hereby declares its intent to adopt the General Plan Amendment and Rezone for the Capital Reserve Project (EG-14-008), as described in Exhibit A and illustrated in Exhibit B, based upon the following findings:

General Plan Amendment

<u>Finding:</u> There is substantial benefit to be derived from the proposed amendment to change the General Plan land use designation from Commercial to Commercial, Medium Density Residential, Public Open Space/Recreation, and Private Streets.

<u>Evidence:</u> The Project is the site of a former nursery operation. The buildings have been vacant since 2012 and there have been no other proposed uses for the parcel. The conversion of the site to allow residential and commercial will promote a variety of uses to occupy the site. The proposed Project is consistent with Economic Element of the General Plan Policies which encourage full and efficient use of vacant and underutilized parcels. It is also consistent with the Land Use Element goal of a high quality of life for all residents. The Project will bring residential, recreational, and associated commercial uses to the community.

Rezone

<u>Finding:</u> The proposed Rezone is consistent with the General Plan goals, policies, and implementation programs.

<u>Evidence:</u> The proposed Rezone is consistent with the proposed General Plan land use map, which would designate the Project site as Commercial, Medium Density Residential, Public Open Space/Recreation, and Private Streets, as provided in General Plan Policy LU-3. Additionally, the proposed Rezone does not alter the allowed intensity or density of development beyond that contemplated in the General Plan.

AND, BE IT FURTHER RESOLVED, that the City Council of the City of Elk Grove hereby declares its intent to approve the Tentative Subdivision Map and Design Review for Tentative Subdivision Map Layout for Capital Reserve Project (EG-14-008), as described in Exhibit A and illustrated in Exhibit C, subject to the Conditions of Approval contained in Exhibit D (all incorporated herein by this reference), based upon the following findings:

Tentative Subdivision Map

<u>Finding</u>: None of the findings (a) through (g) below in Section 66474 of the California Government Code that require a City to deny approval of a tentative map apply to this project.

- a. That the proposed map is not consistent with applicable general and specific plans as specified in Section 65451.
- b. That the design or improvement of the proposed subdivision is not consistent with applicable general and specific plans.
- c. That the site is not physically suitable for the type of development.
- d. That the site is not physically suitable for the proposed density of development.
- e. That the design of the subdivision or the proposed improvements is likely to cause substantial environmental damage or substantially and avoidably injure fish or wildlife or their habitat.
- f. That the design of the subdivision or type of improvements is likely to cause serious public health problems.
- g. That the design of the subdivision or type of improvements will conflict with easements acquired by the public at large, for access through or use of, property within the proposed subdivision.

Evidence:

- (a) As described in the Project staff report, the proposed Project is consistent with the Elk Grove General Plan. The proposed map is consistent with the proposed land use designation and policies in the Elk Grove General Plan, which has designated this site as Commercial, Medium Density Residential, Public Open Space/Recreation, and Private Streets. The subdivision map will allow for medium density residential housing at a consistent lot size.
- (b) As described in the Project staff report, the proposed Project, the proposed subdivision design, lot sizes, lot configurations, and proposed infrastructure improvements are consistent with the General Plan for the proposed site.
- (c) The site is physically suitable for medium residential and commercial development. The General Plan land use map has anticipated the Project site for commercial development. The proposed General Plan land use designation and policies for this site are Commercial, Medium Density Residential, Public Open Space/Recreation, and Private Streets Access to the site will be provided or is available. Necessary services and facilities are available or can be provided. Therefore, the site is physically suitable for the medium density residential and commercial development proposed.
- (d) As described in the Project staff report, all residential lots proposed by the Project are consistent with the allowed densities as provided under the General Plan. Services and facilities to serve the projects, including water, sewer, electricity, and other utilities, will be provided or are available. Therefore, the sites are appropriate for the proposed density of development.

- (e) The Project site is physically suitable for the proposed type of development based upon the analysis presented in the Subsequent Environmental Impact Report prepared for the Project.
- (f) The design of the subdivision will not cause serious public health problems based upon the analysis presented in the Subsequent Environmental Impact Report prepared for the Project.
- (g) The design of the subdivision will not conflict with easements acquired by the public at large as demonstrated by review of the Project by the City's Public Works Department.

Design Review

<u>Finding #1</u>: The proposed project is consistent with the objectives of the General Plan, complies with applicable zoning regulations, Specific Plan provisions, Special Planning Area provisions, and Citywide Design Guidelines adopted by the City.

<u>Evidence:</u> The site layout has been reviewed against the Citywide Design Guidelines for residential subdivisions and meets all applicable design requirements. The proposed subdivision map and related plans provide all the design elements required by the Citywide Design Guidelines, including interconnected street system, pedestrian connectivity, and sufficient open space and landscaping. The conditions of approval and subsequent design review of future residential development will ensure consistency with all standard requirements.

<u>Finding #2:</u> The proposed project will not create conflicts with vehicular, bicycle, or pedestrian modes of transportation.

<u>Evidence</u>: The proposed subdivision and layout provides adequate off-site access and on-site circulation for vehicle, bicycle, and pedestrian modes and sufficient parking for vehicles and bicycles consistent with applicable requirements. The Project includes pedestrian connectivity from the neighborhood to Laguna Springs Drive and Elk Grove Boulevard.

<u>Finding #3</u>: The residential subdivision is well integrated with the City's street network, creates unique neighborhood environments and establishes a pedestrian friendly environment.

<u>Evidence:</u> The Project includes an interconnected street system as well as sufficient open space and landscaping. The Project also provides pedestrian connectivity from the neighborhood to Laguna Springs Drive and Elk Grove Boulevard. The proposed design blends seamlessly into the surrounding neighborhood and the street pattern encourages walking.

PASSED AND ADOPTED by the City Council of the City of Elk Grove this 10th day of December 2014.

GARY DAVIS, MAYOR of the CITY OF ELK GROVE

ATTEST:

APPROVED AS TO FORM:


ASON LINDGREN CITY CLERK

JONATHÁN P. HOBBS, CITY ATTORNEY Exhibit A
Capital Reserve (EG-14-008)
Project Description

PROJECT DESCRIPTION

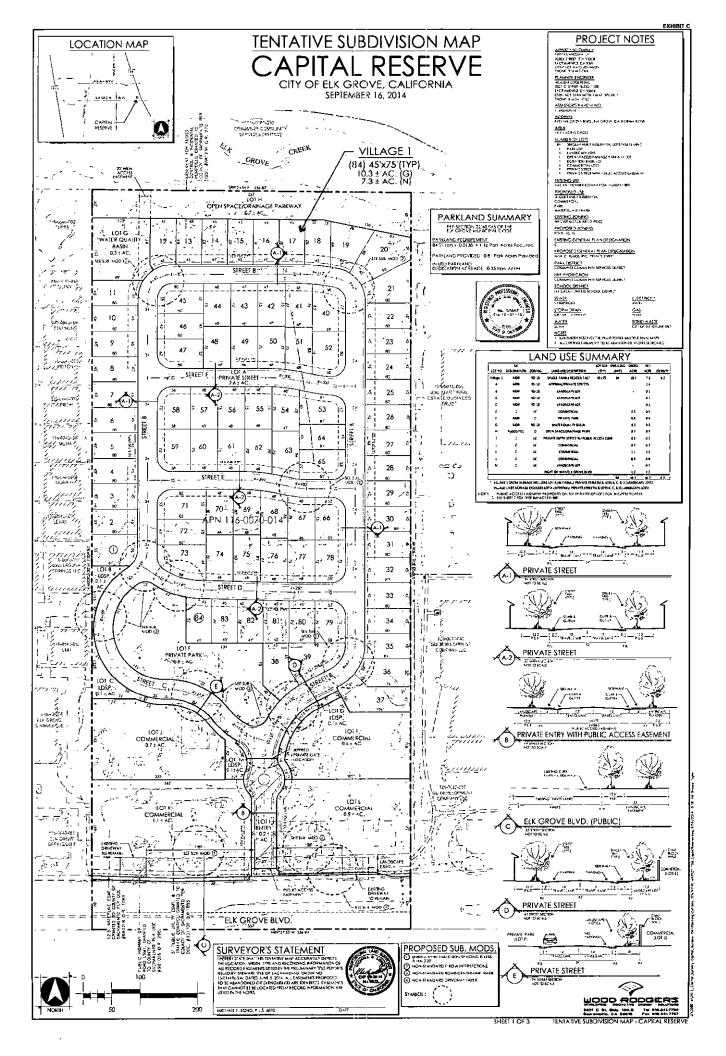
The proposed Capital Reserve Project (Project) consists of a General Plan Amendment from Commercial to a mix of Commercial, Medium Density Residential, and Public Open Space/Recreation and Private Street; a Rezone from SPALCF and AR-10(PDC) to LC, RD-10, and O; and a Tentative Subdivision Map (and concurrent Design Review for subdivision layout) to subdivide the site into 84 residential lots, 4 commercial lots, and various other lots for a park, open space, and a drainage/water quality basin. The Project includes the removal of select trees per arborist recommendation and/or for future development.

Exhibit B Capital Reserve (EG-14-008) General Plan Amendment and Rezone

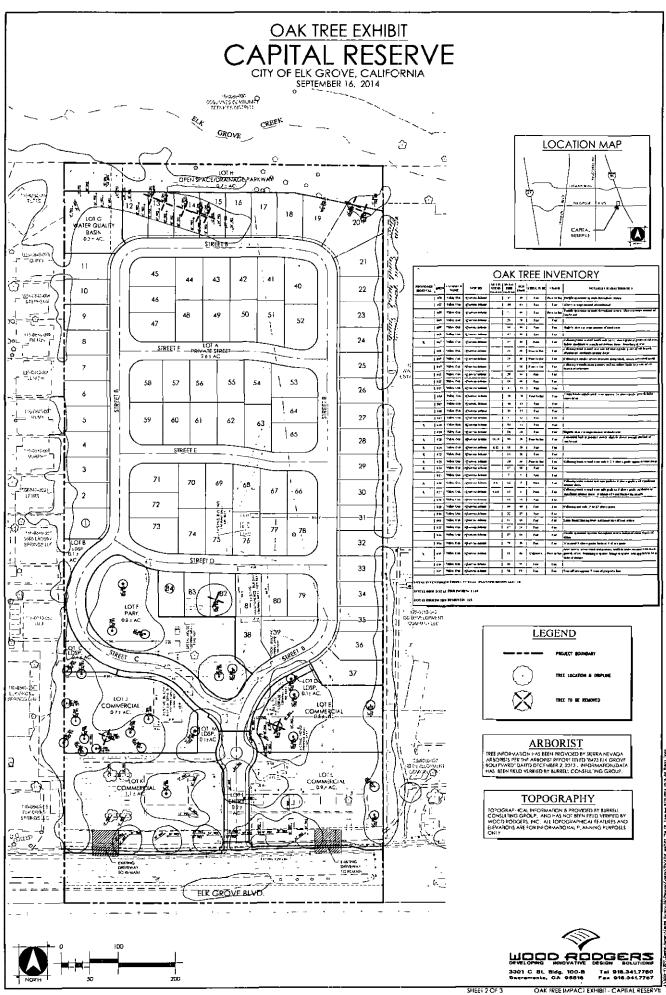


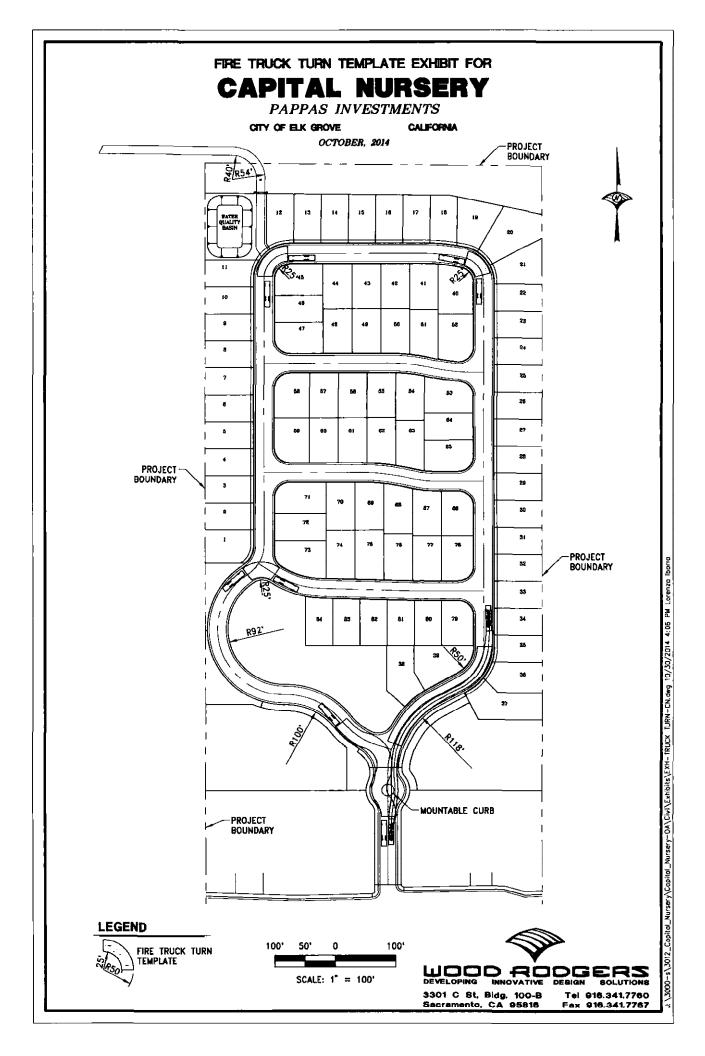
WOOD ACCOERS ပ္ပ ņ ŭ Proposed Zoning FIX GROVE BIVD. 80-10 01-10 SPALC: - - <u>-</u> - - -15 2 CAPITAL RESERVE ELK GROVE, CALIFORNIA JULY 2, 2014 REZONING SUMMARY TABLE REZONE EXHIBIT LAND USE DESCRIPTION
AGARESTERNTAL 13
AGARESTERNTAL 2
RISTORNIAL DENSITY 10
PARK (DOEN DENSITY 10
CLEMPERTAL
CLEMPERTAL ZONING DESIGNATION AR-10(PDC) AR-15FALEC) RD-10 8 9 9 Existing Zoning EIX GROVE BLVD. AR-10 (PDC) 120±AC. AR-2 (SPALCF) 47±AC. 7 = T : 2

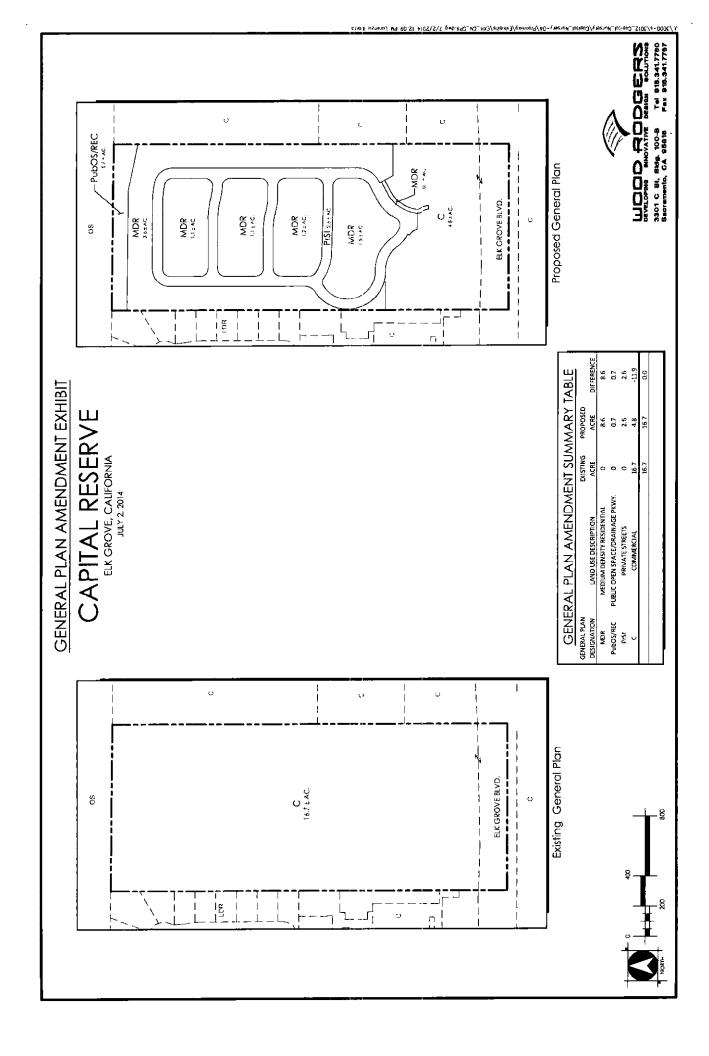
Exhibit B Capital Reserve (EG-14-008) Rezone



PRELIMINARY GRADING & DRAINAGE EXHIBIT CAPITAL RESERVE CITY OF ELK GROVE, CALIFORNIA SEPTEMBER 16, 2014 CKEEK GROVE . LOT H - OPEN SPACE/DRAINAGE PARKWAY P+38.0 6 P+30.2 P-36.2 - n. 29.27 12 put (w) FL 28.87 10 TM (H-5)-FL 28.12 17 IN (E) #7 P+35.8 ELK GROVE BOULEVARD 3301 G SI, 8469 100-B Tel 616.341.7760 Biogramments, CA 98876 Fax 616.341,7767 TENTATIVE SUBDIVISION MAP - CAPITAL RESERVE SHEET 3 OF 3







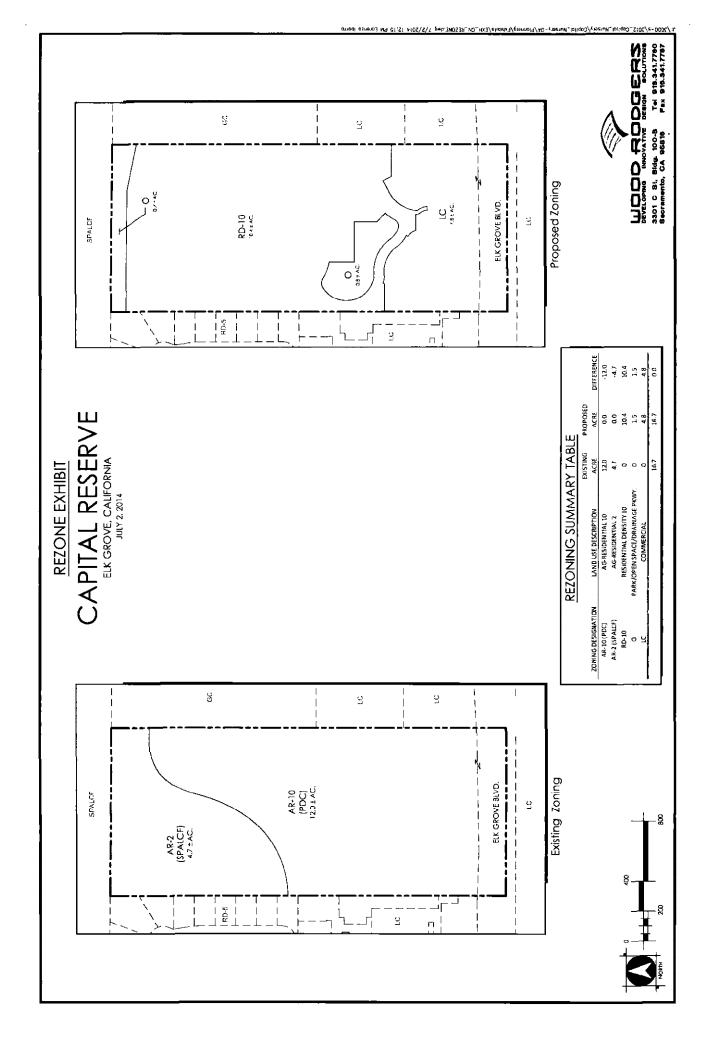


Exhibit D Capital Reserve (EG-14-008) Conditions of Approval

	Conditions of Approval	Timing/ Implementation	Enforcement/ Monitoring	Verification (date <u>and</u> Signature)
(D)	On Going 1. The Project approved by this action is for a General Plan Amendment, Rezone, and Tentative Subdivision Map, and Design Review for subdivision layout as illustrated in the approved plans as follows (Exhibit B):	On-Going	Planning	
	 Tentative Subdivision Map dated September 16, 2014 			
	Deviations from the approved plans shall be reviewed by the City of Elk Grove (City) for substantial compliance and may require amendment by the appropriate hearing body.			
 %	The Applicant/Owner or Successors in Interest (hereby referred to as the "Applicant") shall indemnify, protect, defend, and hold harmless the City, its officials, agents, employees, and volunteers from and against any and all claims, damages, demands, liability, costs, losses or expenses including without limitation court costs, reasonable attorney's fees and expert witness fees arising out of this Project including challenging the validity of this approval or any environmental or other documentation related to approval of this Application	On-Going	Planning	
က်	This action does not relieve the Applicant of the obligation to comply with all codes, statutes, regulations, and procedures.	On-Going	Planning	
4.	Except as otherwise specified or provided in these conditions, the Project shall conform to the development standards and design requirements adopted by the City, specifically including but not limited to the following:	On Going	Planning Public Works Building	
	 The City Zoning Code (Title 23 of the EGMC) EGMC Chapter 19.12 (Tree Preservation and Protection) EGMC Chapter 14.10 (Water Efficient Landscape Requirements) EGMC Title 16 (Building and Construction) 			

Verification (date <u>and</u> <u>Signature)</u>						
Enforcement/ Monitoring	Public Works SCWA SASD SMUD PG&E	Planning Public Works CCSD SCWA SASD	Planning Public Works Building CCSD SCWA SASD	SCWA	SCWA	CCSD Parks Public Works
Timing/ Implementation	On Going	On-Going	On-Going	On-Going	On-Going	On-Going OnGoing
Conditions of Approval		The Applicant shall pay all plan check fees, impact fees, or other costs as required by the City, the Cosumnes Community Services District (CCSD), Sacramento Area Sewer District (SASD), Sacramento County Water Agency (SCWA), or other agencies or services providers as established by law.	Approval of this Project does not relieve the Applicant from the requirements of subsequent permits and approvals, including but not limited to the following: • Grading Permit and Improvement Plan • Final Map • Building Permit and Certificate of Occupancy • Section 404, 401, 1602, or other State or Federal environmental permit (if applicable) • Requirements of the Sacramento Metropolitan Air Quality Management District • Fire permit	Water supply will be provided by the Sacramento County Water Agency.	The Applicant shall provide public water service to each building.	The park site (Lot F) shall be maintained by a Homeowners Association. The driveways on Elk Grove Blvd shall be limited to right- in/right-out turn movements only.
	ဟ်	ဖ	~	ωi	တ်	1 0.

	Conditions of Approval	Timing/ Implementation	Enforcement/ Monitoring	Verification (date <u>and</u> <u>Signature)</u>	
Wen Cor Res has be con	Improvement Plans Comply with, record, and pay the initial deposit for the Mitigation Monitoring and Reporting Programs (MMRPs) associated with Capital Reserve Project and the 2013-2021 Housing Element. Until the MMRP has been recorded, no final subdivision map for the subject property shall be approved and no grading, building, sewer connection, water connection, or occupancy permit from the City or County will be approved.	Prior to issuance any plans or permits associated with this project the applicant shall Record the MMRP.	Planning 1. MMRP Recorded		
A 20 5 74	A deposit of \$8,000 for monitoring mitigation measures applicable to this development shall be paid to the City in order to assure MMRP compliance. If actual City monitoring costs exceed the initial estimate, a revised estimate and/or supplemental bill(s) will be submitted to the applicant.	Prior to issuance of any plans or permits associated with this project, the applicant shall submit the deposit to the City of Elk Grove.	Planning		
E # A P # E	The Planning Division shall be notified immediately if any prehistoric, archaeologic, or paleontologic artifact is uncovered during construction. All construction must stop and an archaeologist that meets the Secretary of the Interior's Professional Qualifications Standards in prehistoric or historical archaeology shall be retained to evaluate the finds and recommend appropriate action.	Improvement Plan	Planning		
▼ ▼ ○ ○ ○ ○ ○ ○ ○ ○ ○ ○ ○ ○ ○ ○ ○ ○ ○	A note stating the above shall be placed on the Improvement Plans. All construction must stop if any human remains are uncovered, and the County Coroner must be notified according to Section 7050.5 of California's Health and Safety Code. If the remains are determined to be Native American, the procedures outlined in CEQA Section 15064.5 (d) and (e) shall be followed. A note stating the above shall be placed on the Improvement Plans	Improvement Plans	Planning		

	Conditions of Approval	Timing/ Implementation	Enforcement/ Monitoring	Verification (date <u>and</u> Signature)
16.	Applicant shall prepare and submit a drainage study to the satisfaction of Public Works and in accordance with City of Elk Grove Storm Drainage Master Plan, Improvement Standards, General Plan, and any specific, area, or master plans.	Improvement Plan Submittal or Prior to Issuance of Grading Permit(s)	Public Works	
17.	The Applicant shall prepare and submit a Post-Construction Stormwater Quality Control Plan in accordance with the City of Elk Grove Improvement Standards and most recent version of the Stormwater Quality Design Manual for the Sacramento Region. The Applicant shall also submit a separate maintenance manual describing proper maintenance practices for the specific treatment controls to be constructed.	Prior to Improvement Plan Approval and Prior to Issuance of Grading Permits	Public Works	
<u>∞</u>	The Applicant shall execute a maintenance agreement with the City for stormwater quality control treatment devices to the satisfaction of Public Works.	Improvement Plan	Public Works	
<u>ල</u>	The landscape easement along Elk Grove Boulevard shall be landscaped consistent with the existing streetscape improvements along the Boulevard and per the Elk Grove Design Guidelines.	Improvement Plans	Planning	
20.	The Applicant shall use graffiti-resistant paint, clear graffiti resistant coating, or climbing vegetation on all masonry walls, to the satisfaction of the Planning Department.	Improvement Plans	Planning	
21.	The Applicant shall submit landscape improvement plans (minimum planting, irrigation, and grading) meeting the requirements of the City's Zoning Codes, Elk Grove Design Guidelines for Residential Development, and the Water Efficient Landscape Ordinance (WELO) for the following: all lettered Landscape Lots, lettered Park Lots, open space lots (if improved), and any residential model home landscapes, and production typical landscapes meeting the thresholds of the WELO.	Improvement Plans	Landscape	
22.	The Applicant shall submit landscape and civil improvement plans and specifications for the park site and trail to the CCSD for review and approval.	Improvement Plans	CCSD Parks	
23.	The Applicant shall construct and install the park site and trail according to plans and specifications approved by the City and CCSD.	Improvement Plans	CCSD Parks	

	Conditions of Approval	Timing/ Implementation	Enforcement/ Monitoring	Verification (date <u>and</u> Signature)
The CCS The Space space fence home	The Applicant shall install full or partial open fencing as directed by the CCSD, consisting of half-height block wall and half-height tubular steel. The fencing shall be installed on all homeowner parcels along the open space corridor. Fence specifications shall be approved by CCSD. The fence shall be located on the homeowners' property. Accordingly, general maintenance, repair, or replacement of the fence is the responsibility of the homeowner.	Improvement Plans/On-Going	CCSD Parks	
of S	Connection to the SASD sewer system shall be required to the satisfaction of SASD. SASD Design Standards apply to any on-site and off-site sewer construction.	Improvement Plan Submittal	SASD	
Eac the any builte	Each parcel with a sewage source shall have a separate connection to the SASD public sewer system. If there is more than one building in any single parcel and the parcel is not proposed for split, then each building on that parcel shall have a separate connection to a private onsite sewer line or SASD public sewer line.	Improvement Plan Submittal	SASD	
Sev to (s inst	Sewer easements may be required. All sewer easements shall be dedicated to SASD, in a form approved by the District Engineer. All SASD sewer easements shall be at least 20 feet in width and ensure continuous access for installation and maintenance. SASD will provide maintenance only in public right-of-ways and in easements dedicated to SASD.	Improvement Plan Submittal	SASD	
SASD Map of whiche of disc sizes areas "Minim" Shed-compli	SASD shall require an approved sewer study prior to recordation of Final Map or submittal of improvement plans for plan check to SASD, whichever comes first. The sewer study shall demonstrate the quantity of discharge and any "flow through sewage" along with appropriate pipe sizes and related appurtenances from this subject and other upstream areas and shall be done in accordance with the SASD's most recent "Minimum Sewer Study Requirements". The study shall be done on a no "Shed-Shiff" basis unless approved by SASD in advance and in compliance with the SASD Design Standards.	Improvement Plan Submittal or Final Map, whichever occurs first	SASD	
The line. Age	The Applicant shall provide separate public water to each parcel. All water lines within a public right-of-way or within easements dedicated to SCWA. Easements shall be reviewed and approved by Sacramento County Water Agency prior to Improvement Plan approval of Final Map approval, whichever occurs first.	Improvement Plan Submittal or Final Map, whichever occurs first	SCWA	

	Conditions of Approval	Timing/ Implementation	Enforcement/ Monitoring	Verification (date <u>and</u> Signature)
30.	The Applicant shall destroy all abandoned wells on the proposed Project site in accordance with the requirements of the Sacramento County Environmental Health Division. Clearly show all abandoned/destroyed wells on the improvement plans for the project. Prior to abandoning any existing agricultural wells, Applicant shall use water from agricultural wells for grading and construction.	Improvement Plans	SCWA	
<u>8</u>	All entrance points shall meet minimum fire department turning radius of 25 feet inside and 50 feet outside.	Improvement Plans	CCSD Fire	
35.	The Applicant shall provide a trail (10-feet wide AC with 2-foot wide Decomposed Granite of either side) that connects Street B through Lot G to Laguna Springs Drive. The trail shall be located on the south side of Elk Grove Creek within the landscape corridor.	Improvement Plans	CCSD Parks	
33	The park site (Lot F) shall be designed and constructed in accordance with CCSD park standards including the provision of a playground and picnic facilities subject to CCSD review and inspection if the park is to receive any portion of a Quimby in lieu credit. Any such credit shall comply with the provisions of EGMC Chapter 22.40 (Park and Recreation Dedication and Fees).	Improvement Plans	CCSD Parks	
34	The Applicant shall submit landscape and civil improvement plans and specifications for corridors to the CSD for review and approval.	Improvement Plans	CCSD Parks	
35.	The Applicant shall design and install Lot 'I' Entry as a 35' commercial driveway in accordance with the City of Elk Grove Improvement Standards and to the satisfaction of Public Works.	Improvement Plans	Public Works	
36.	The Applicant shall design and install a landscape corridor and 6' sidewalk adjacent to Elk Grove Blvd as shown on the tentative map along the project frontage to the satisfaction of Public Works.	Improvement Plans	Public Works	

	Tin mplen	Timing/ Implementation	Enforcement/ Monitoring	Verification (date <u>and</u> Signature)
The Applicant shall provide an emergency vehicular access to the Project Site. The access shall be defined to the satisfaction with Cosumnes Community Services District Fire Department, prior to recordation of the first Final Map. The access shall be improved, to the satisfaction of the City, prior to the issuance of the 30 th residential of 30 th Building Permit.	Defin scord Fir map/ orior to f 30 th Buildi	Defined prior to recordation of the First Final map/Improved prior to issuance of 30th Residential Building Permit	CCSD Fire/Public Works/Planning	
The trail required in Condition #32 may, in the sole discretion of the City, satisfy this requirement subject to design and construction to City and CCSD Fire satisfaction. This may include additional paved width and structural design to support fire apparatus access and concurrent resident evacuation.			:	
The Applicant shall dedicate to the City of Elk Grove a 20' wide access easement within Lot 'G' to the satisfaction of Public Works.	Щ	Final Map	Public Works	
The Applicant shall record a reciprocal access and parking agreement between Lots 'J' and 'K' and Lots 'E' and 'L' including but not limited to common area ownership, maintenance, joint access and parking to the satisfaction of Public Works.		Final Map	Public Works	
The Applicant shall dedicate all private streets as an easement to allow access for services such as utility and emergency vehicles.		Final Map	Public Works	
The Applicant shall dedicate, design, and construct a right-turn pocket for the Project's entrances on Elk Grove Blvd as shown on the tentative map to the satisfaction of Public Works.		Final Map	Public Works	
No future driveways shall be permitted along Elk Grove Blvd. except for the driveways shown on the tentative parcel map.		Final Map	Public Works	
The Applicant shall dedicate a 12.5 foot public utility easement to the City of Elk Grove for underground facilities and appurtenances adjacent to all public streets.		Final Map	Public Works	
The Applicant shall dedicate an access easement over Lot 'l' as shown on the tentative map.		Final Map	Public Works	
Lot 'H' shall be dedicated to the City of Elk Grove in fee title to the satisfaction of Public Works.		Final Map	Public Works	

Final Map, the Project shall annex into the Street Maintenance Period to a Street Maintenance Community and District No. 1 Zone 3 or a Street Maintenance Community and Libratic to fund a portion of the additional costs for long-term maintenance related to serving the new development. The on process can take several months, so applicants should plan gly. The application fee for the annexation is due prior to the on of intention to Levy Street Maintenance Assessments. For information on this District, District, Shall an annual Mello-Roos Community Facilities District special tax to information and repair and replacement of fire station and fire and emergence equipment. In the even that property fails to approve the annual special tax, no building permits for the shall be issued. ItaCertificate of Occupancy ItaCertifi	Verification (date <u>and</u> Signature)						
of Approval I annex into the Street Maintenance or a Street Maintenance Community of the additional costs for long-term erving the new development. The limonths, so applicants should plan r the annexation is due prior to the set Maintenance Assessments. For this District, See Ssessment-other-dist-nfo.asp. al Map, the property owner(s) shall munity Facilities District special tax to strict's fire and emergency services, ir and replacement of fire station quipment. In the even that property special tax, no building permits for the rove Veterans Street Name Program, Project for use on a street within the blicy and to the satisfaction of Public stricts in the satisfaction of the satisfaction of the satisfaction of the satisfaction of the Planning Director. It all wood fence along the western to the existing single-family satisfaction of the Planning of the Planning of the Planning single-to the satisfaction of the satisfaction	Enforcement Monitoring	Finance	CCSD Fire	Public Works	Public Works	Planning	Planning
l annex into the Street Maintenance Commoditude additional costs for long-lerving the new development. If months, so applicants should a months, so applicants should a the annexation is due prior to set Maintenance Assessments. It is District, District, Street Maintenance Assessments. It is District, Street Maintenance Assessments of this District, and replacement of fire standipment. In the even that prographecial tax, no building permits for strict's fire and emergency servitir and replacement of the extentish for rove Veterans Street Name Prographecial tax, no building permits for rove Veterans Street Name Prographicy and to the satisfaction of Project for use on a street within blicy and to the satisfaction of the Project for use on a street within screening along the western programments. If pavements along the satisfaction of the Planning Diresing 11 shall be 15 feet. Landscandiple as a satisfaction of the Planning single-fastisfaction of the existing single for the satisfaction of the Planning Diresing 11 adjacent to the existing single Planning blandiple Planning Diresing 11 adjacent to the existing single Planning Diresing 11 adjacent to the satisfaction of the Planning Diresing 11 adjacent to the satisfaction of the Planning Diresing 11 adjacent to the satisfaction of the Planning Diresing 11 adjacent to the satisfaction of the Planning Diresing 11 adjacent to the satisfaction of the Planning Diresing 11 adjacent to the satisfaction of the Planning Diresing 11 adjacent to the satisfaction of the Planning Diresing 11 adjacent to the satisfaction of the Planning Diresing 11 adjacent to the satisfaction of the Planning Diresing 11 adjacent to the Planning Diresing 11 and 12 adjacent 11 and 12 adjacent 11 and 12 adjacent 12	Timing/ Implementation	Final Map	Final Map	Final Map	Prior to Issuance of Building Permit	Prior to Issuance Certificate of Occupancy for Lots #2 thru 11	Prior to Issuance Certificate of Occupancy for
	Conditions of Approval	he Street Maintena aintenance Comminal costs for long-live development. applicants should ion is due prior to ce Assessments. District, er-dist-nfo.asp.	Prior to the recordation of the Final Map, the property owner(s) shall approve an annual Mello-Roos Community Facilities District special tax to fund a portion of the cost of the District's fire and emergency services, maintenance, operation, and repair and replacement of fire station facilities, and fire and emergence equipment. In the even that property owner(s) fails to approve the annual special tax, no building permits for the property shall be issued.	A street name, from the City of Elk Grove Veterans Street Name Program, if available shall be assigned to the Project for use on a street within the subdivision in accordance to City Policy and to the satisfaction of Public Works.	deteriorated ne improvemone im		The Applicant shall install an 8-foot tall wood fence along the western property line (Residential lots #2 thru 11) adjacent to the existing single-family homes on Swanbrook Court to the satisfaction of the Planning

	Conditions of Approval	Timing/ Implementation	Enforcement/ Monitoring	Verification (date <u>and</u> Signature)
Acce	Acceptance of Public Improvements			
.99	Identification signage issued by Public Works shall be mounted by the	Prior to	Public Works	
	Applicant during streetlight installation in accordance with the approved	Acceptance of		
	plans.	Public		
		Improvements		

CERTIFICATION ELK GROVE CITY COUNCIL RESOLUTION NO. 2014-284

STATE OF CALIFORNIA)	
COUNTY OF SACRAMENTO)	SS
CITY OF ELK GROVE)	

I, Jason Lindgren, City Clerk of the City of Elk Grove, California, do hereby certify that the foregoing resolution was duly introduced, approved, and adopted by the City Council of the City of Elk Grove at a regular meeting of said Council held on December 10, 2014 by the following vote:

AYES: COUNCILMEMBERS: Davis, Hume, Detrick, Ly, Suen

NOES: COUNCILMEMBERS: None

ABSTAIN: COUNCILMEMBERS: None

ABSENT: COUNCILMEMBERS: None

Jason Lindgren, City Clerk City of Elk Grove, California